Comprehensive Plan Update

SWt

Resource Mapping

South Whitehall Township

PC Workshops

March 8, 2022



comprehensive plan

update

2022 Strategies: Resource Protection

Identify and prioritize resources that are important to the unique characteristics of the Township.

2021 Aerial Imagery

Resource Mapping

South Whitehall Township

Pictometry, Eagleview, Lehigh County GIS/IT

"Where should we protect?"

Resource Mapping

Where should we protect?

Pictometry, Eagleview, Lehigh County GIS/IT

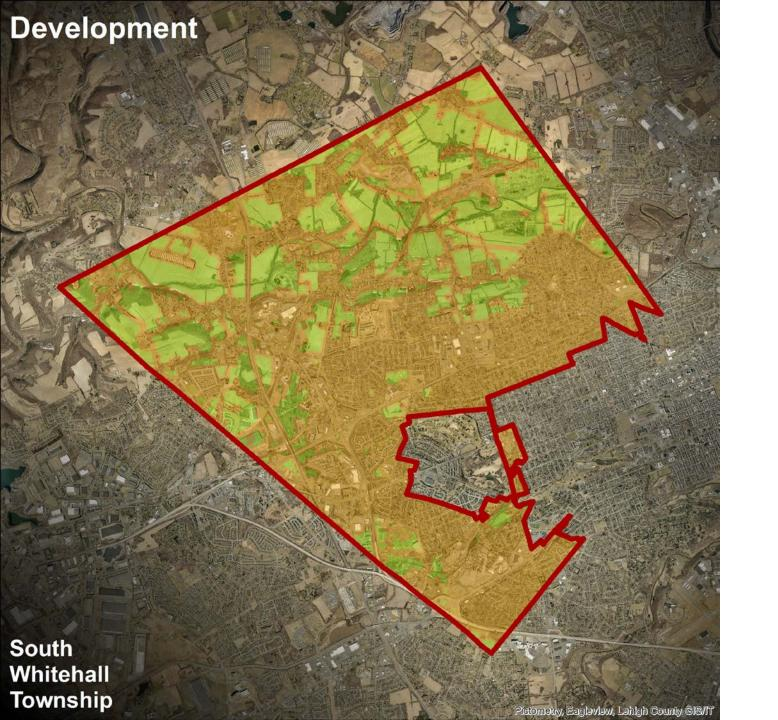
South Whitehall Township



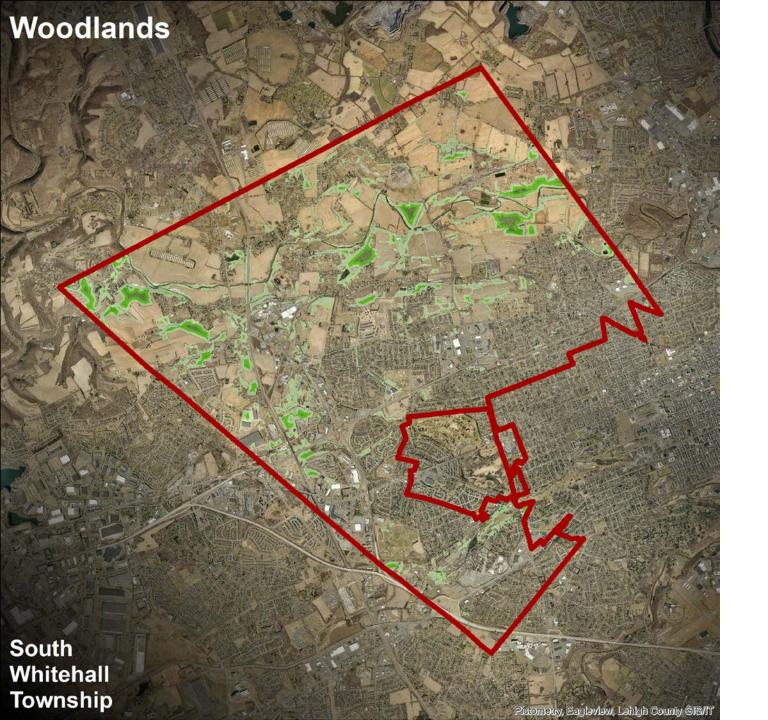
South Whitehall Township

Pictometry, Eagleview, Lehigh County GIS/IT





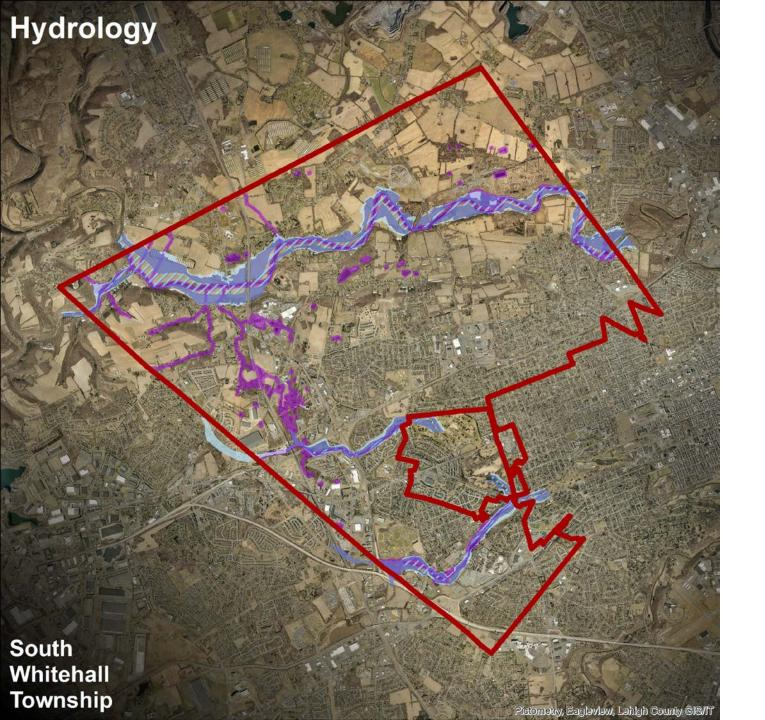
TOTALACRES	11,040
developed	7,693
undeveloped	3,346



WOODLANDS	1,541
Edge	1,297
Near Edge	197
Core	47



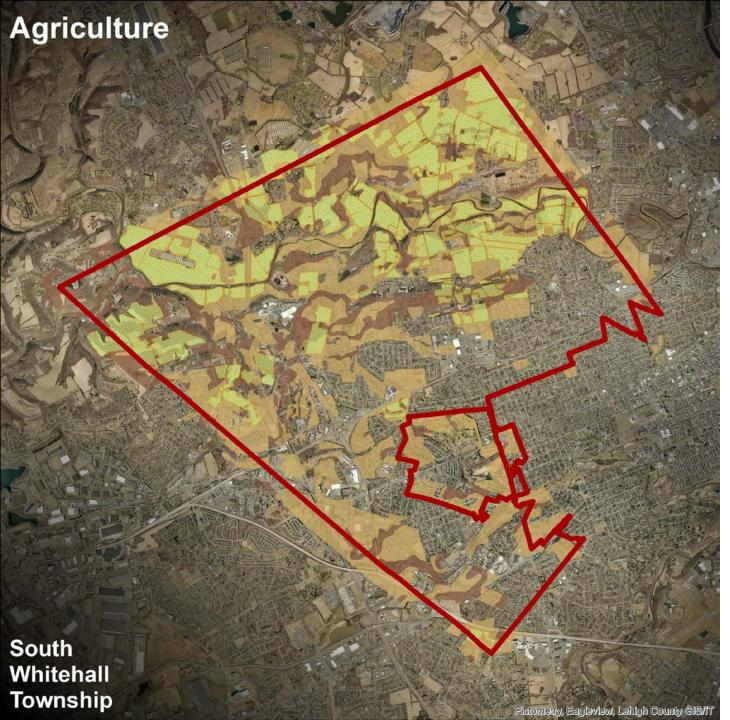
STEEP SLOPE AREAS	2,433
15%-25% slopes	334
greater than 25% slopes	1,198
slope buffer area	900



HYDROLOGY	
riparian areas	849
floodway	396
100-year floodplain	486
500-year flooplain	171



NAME
Blumer House
Daniel Troxell House and Blacksmith Shop
Dorneyville Crossroads Settlement
Guth Covered Bridge
Guth House
Haines Grist Mill
Iron Bridge
Lime Kilns
Peter Troxell House
Romig's Mill (Saeger's Mill)
Wehr Covered Bridge



FARMLAND^

Agricultural Lands	2,354
Agricultural Conservation Easements	71
Agricultural Security Areas	79
^LVPC data	

AG SOILS	
All areas are prime farmland	4,477
Farmland of statewide importance	1,648

Natural Heritage Areas

Resource Mapping

NATURAL HERITAGE AREAS	
1. Crackersport Road Wetlands	175
2. Fullerton Forest	na
Supporting Landscapes	2,410

Pictometry, Eagleview, Lehigh County GIS/IT

South Whitehall Township

"Preserved" Open Space

Resource Mapping

"PRESERVED" OPEN SPACE	
Public Parks & Rec	390
Schools	294
Private Parks & Rec	272
Preserved Farmland	81
Conservation Easement	2

South Whitehall Township

Pictometry, Eagleview, Lehigh County GIS/IT