## Comprehensive Plan Update

SWI

Planning Commision Workshop I

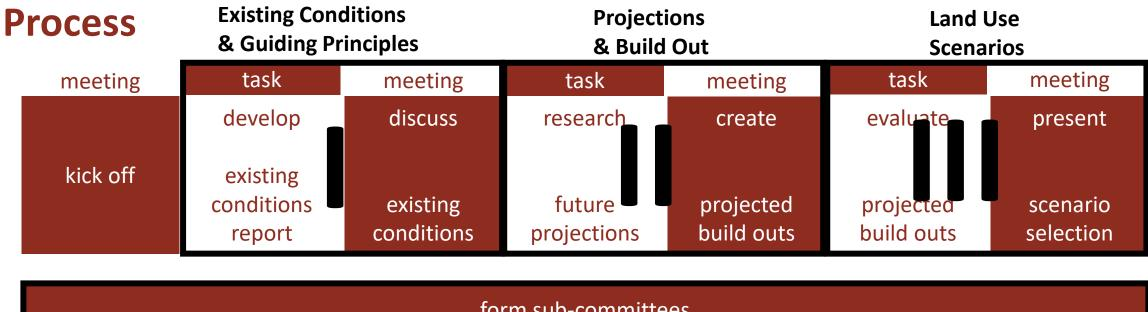
SWT Planning Commission

January 11, 2022

# Planning Commission Meeting

update

comprehensive plan



form sub-committees								
resource protection	housing	transportation & circulation	u v es	community facilities	recreation & open space	catalytic projects		

#### swt

### Public Engagement Process "Deliverables"

- Links on the website...
- <break into separate slides to talk about each one>

January 11, 2022

### comprehensive plan update

SWt

Existing Conditions Report June 18, 2019

swtcompplan.org

comprehensive plan update

swt

updates to demographic profile

may be required due

Census (2020) data

to more recent US

avaílabílíty.

#### January 11, 2022

Protect natural, historical, recreational, scenic, open space, and agricultural, amenities, resources, and assets.

Coordinate future land use, development, and redevelopment, in sync with the capacity of the road network and utilities to absorb changes.

Promote an effective continuation of opportunities, facilities and services for open space, parks, recreation, education, public safety, and wellness.

Promote techniques to limit the sprawling pattern of development, by advocating for land use with more effective smart growth attributes.

Coordinate with PennDOT, LVPC, and adjoining Municipalities, in order to alleviate existing problems and to avoid future conflicts, and to promote opportunities for alternative transportation such as bus service, ride sharing, bicycling, and walking.

Guiding Principles form the foundation for Goals and Objectives.





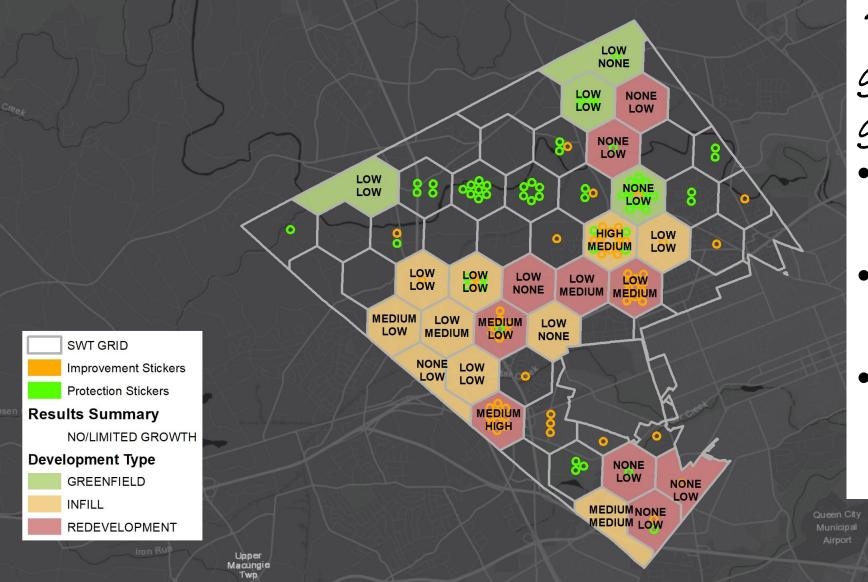






ipdate

January 11, 2022



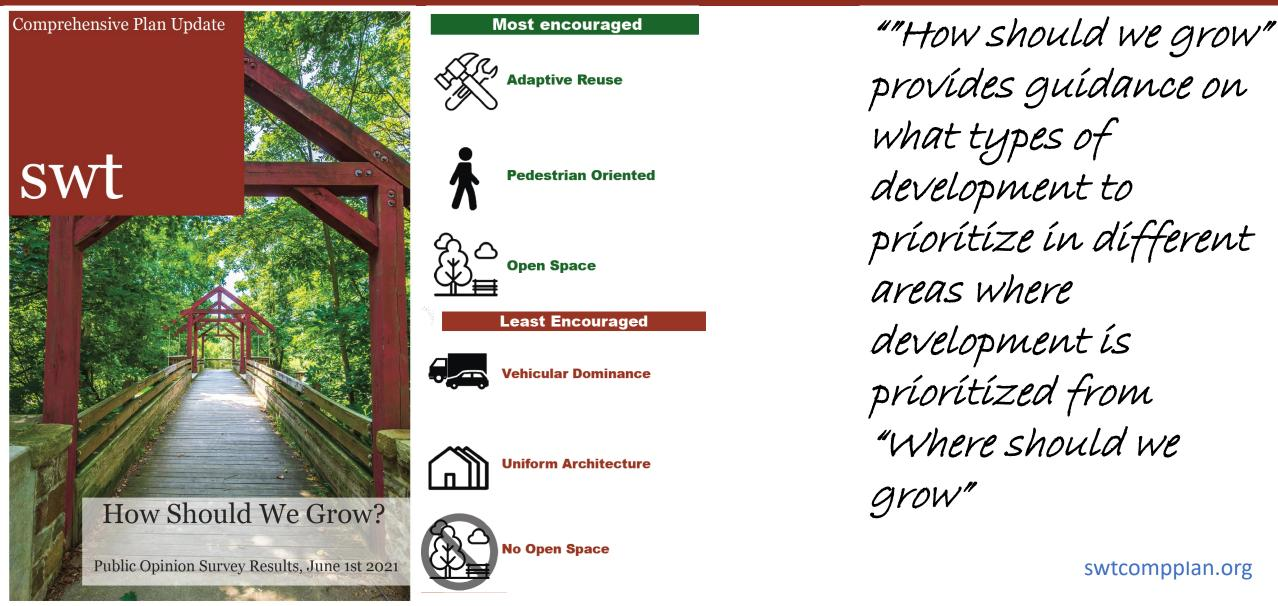
comprehensive plan update

swt

*"Where should we grow?" provídes guídance on:* 

- where to príorítíze development
- where to prioritize protection.
- *where to prioritize improvements.*

January 11, 2022



comprehensive plan update

swt

#### January 11, 2022

update

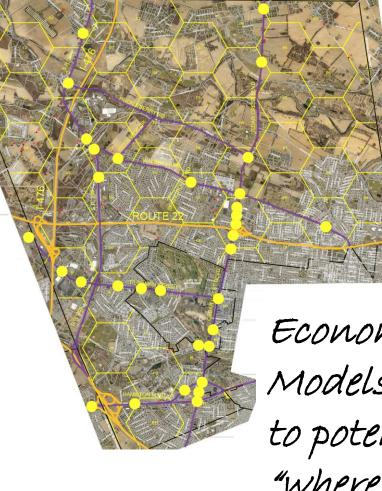
comprehensive plan

STUDY ROADWAYS AND INTERSECTIONS

### Fiscal Impacts Associated with the Comprehensive Plan Build-Out


South Whitehall Township

**Comprehensive Plan Update** 



Economic and Traffic Models provide insight to potential impacts of "where" and "how" should we grow.





January 11, 2022

### South Whitehall Township Comprehensive Plan: A Balanced Path Forward

2009 Comp Plan to be used as a reference to "what worked" and "what didn't work".

Bring the "good stuff" into the updated Comp Plan.

swtcompplan.org



swt

January 11, 2022



comprehensive plan update

swt

FUTURE LV to be used as reference and regional perspective.

January 11, 2022

#### swt

### Now what?

- Compile collected information into a working outline of the new comprehensive plan.
- Working outline will be used by staff/consultants to prepare final infographics and text.
- "Storyboarding"



January 11, 2022

swt

ELEMENTS OF THE COMPREHENSIVE PLAN				
introduction and background	2009			
demographic profile	2009			
statement of goals and objectives	MPC, 2009			
interrelationship of plan components	MPC, 2009			
plan consistency	MPC, 2009			
implementation strategies	MPC			
SI	wtcompplan.org			



January 11, 2022

swt

# **ELEMENTS OF THE COMPREHENSIVE PLAN**

land use plan					
resource protection plan	agriculture resources	historic resources	natural resources	MPC, 2009	
housing plan					
transportation plan	bike pedestrian	transit	traffic	MPC, 2009	
community facilities plan	parks recreation	education	emergency response	<i>MPC, 2009</i>	
community utilities plan	water	wastewater	stormwater	MPC, 2009	